
600 High Street 01

POLICE STATION LOT





Zoom

- 1. All participants will join the meeting with muted microphones.
- 2. Please rename yourself to include your first name.
- 3. Attendees will be unmuted after the presentation.
- 4. During the presentation, you may use the "chat" feature to raise questions or provide comments. We will address questions after the presentation.

VIRTUAL MEETING GUIDELINES

- 5. If you are on the phone, you can use *9 to raise your hand.
- 6. If you have any technical difficulties, please contact us via the chat box.



NOTIFICATION OF RECORDING

This meeting will be recorded and the Dedham Planning & Zoning Department may choose to retain and distribute the video, still images, audio, and/or the chat transcript. By continuing with this virtual meeting, you are consenting to participate in a recorded event. The recordings and chat transcript will be considered a public record. If you do not feel comfortable being recorded, you can turn off your camera and/or mute your microphone, or leave the meeting.

DEMOGRAPHIC QUESTIONS

Dedham Square Planning Committee (DSPC)

MEMBERS



Michael Podolski, Co-Chair Planning Board



Jessica Porter, Co-Chair Planning Board



Amy Haelsen At-Large (Precinct 6)



Alix O'Connell
Parks & Recreation Commission



Nicholas Garlick At-Large (Precinct 3)



Dennis Teehan Select Board



Diane Barry Preston
Council on Aging (Precinct 2)



Lacey Cohen
At-Large (Precinct 4)



Marie-Louise Kehoe At-Large (Precinct 1)



Micah Flynn At-Large (Precinct 6)



Michelle Persson Reilly Finance & Warrant Committee (Precinct 7)



Monica Linari At-Large (Precinct 5)



Peter Smith

Dedham Square Property Owner



Ryan McDermott
Dedham Square Circle (Precinct 7)



Susan Fay At-Large (Precinct 1)



Tara lkenouye At-Large (Precinct 6)

STAFF:



John Sisson

Community Development Director



Michelle Tinger,
Assistant Town Planner

How we got to where we are

MEETINGS

- Committee Meetings every month since September 2019 held in person and then through Zoom
- Community Engagement Working Group meetings twice a month since October 2020
- Combined meeting with the Select Board & Planning Board

NEIGHBORHOOD EVENTS

- Focus groups with merchants, businesses, and stakeholders surrounding the Square
- Community meeting in February 9, 2021 with 170+ residents to share findings and and gather input

COMMUNITY ENGAGEMENT

Postcard Mailouts, Dedham Times, Social Media, In-Person Outreach, Town Website, Email Blasts

CONTINUOUS PLANNING FOR THE FUTURE!

600 High Street (Police Station Lot)

Timeline

FALL 2019

Dedham Square Planning
Committee (DSPC) formed to
study economic development
and future use of Police Station
Site

WINTER/SPRING 2020

DSPC conducted walk audits, interviews with civic groups and residents

SUMMER/FALL 2020

B Abramson Associated. Developed economic and design scenarios for Police Stations redevelopment, examining public and private options

WINTER 2021

Meetings with Dedham Square merchants & businesses, Select Board & Planning Board, and a community meeting with 170+ residents to share findings and get input

FALL 2021 OR SPRING 2022

Town meeting vote on funding for Town Green

SPRING/SUMMER 2021

CURRENT: Community
engagement to understand
priorities, funding needs, grant
opportunities and create rough
design

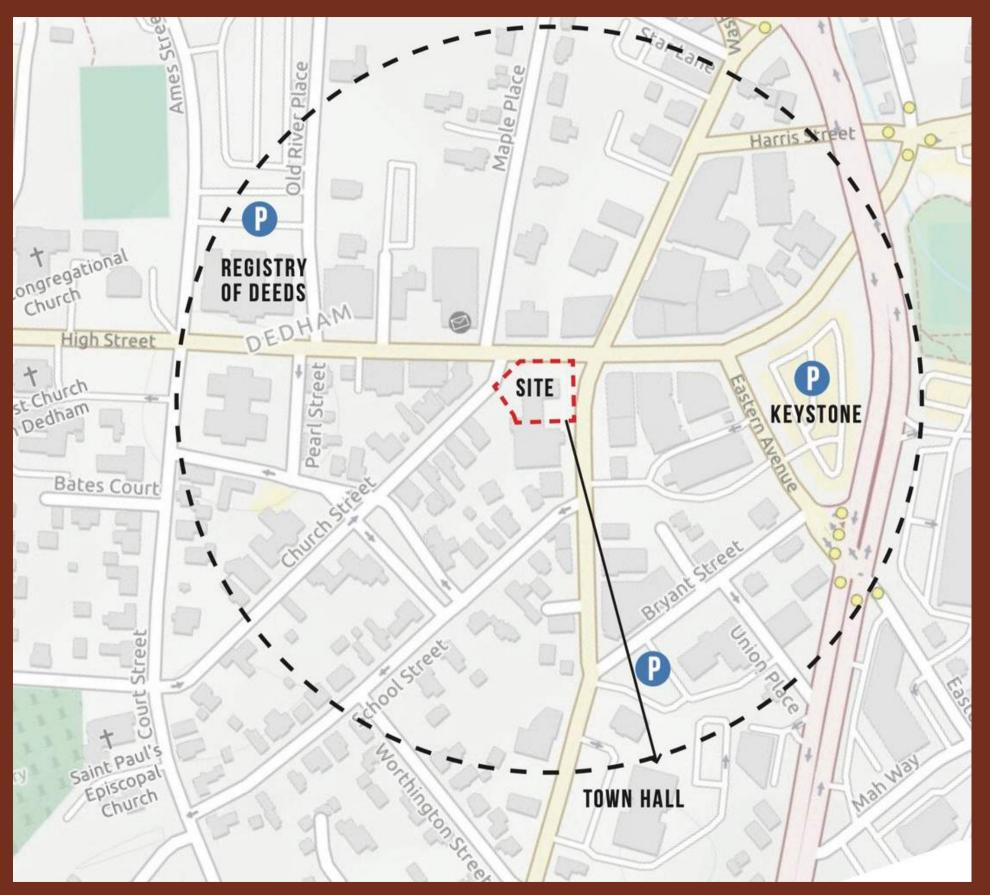
MARCH 2021

The Committee unanimously voted to endorse that the Police Station lot be reused as a public park or space. The vote was unanimous among those in attendance.

	Sell Parcel, Private Development	Keep Parcel & All or Some Buildings	Park/Town Green
ECONOMIC BENEFITS	LOW	LOW	HIGH
COMMUNITY BENEFITS	NONE	LOW/MEDIUM	HIGH
ENVIRONMENTAL BENEFITS	NONE	NONE	HIGH

Project Goals

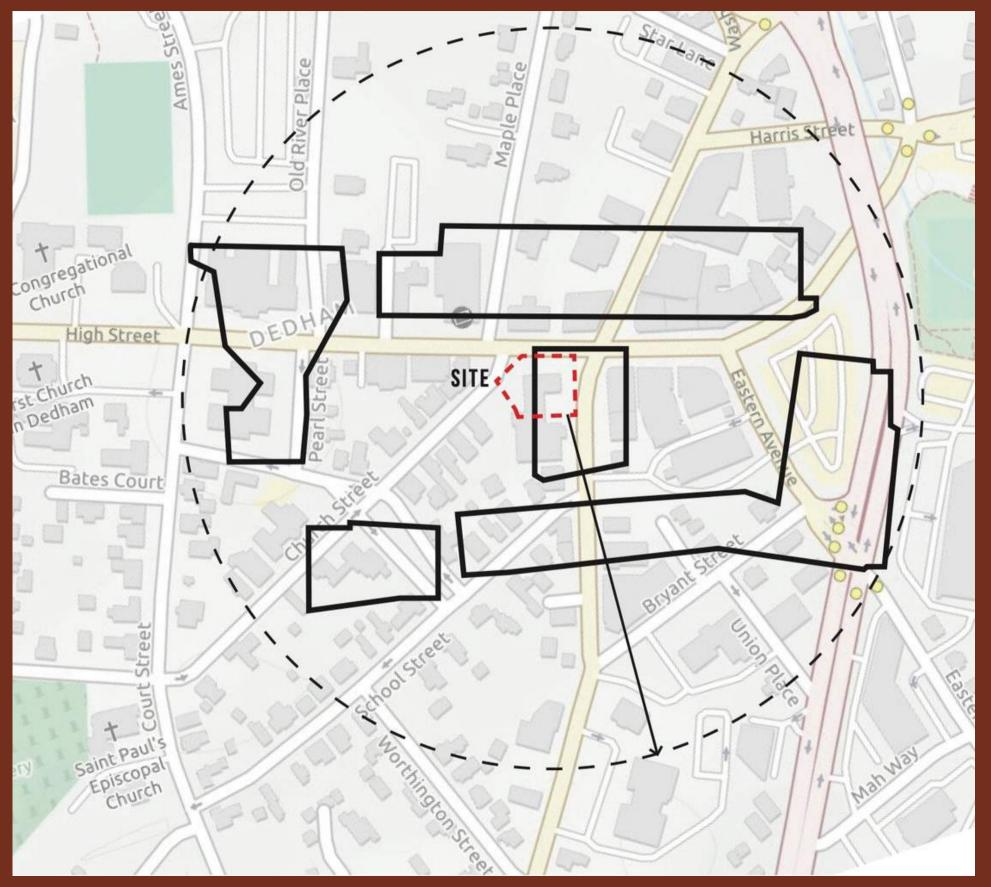
- CREATE DYNAMIC COMMUNITY GATHERING SPACE
- SUPPORT ECONOMIC ACTIVITY FOR LOCAL BUSINESSES
- **ENHANCE SENSE OF PRIDE**
- ENHANCE WALKABILITY AND CONNECTIVITY
- PROMOTE OPEN SPACE AND SUSTAINABILITY



600 High St. is a 3-minute walk from Town Hall



Additional parking at Town owned properties



Dedham Square is similar in scale to Legacy Place

What is the purpose of this event?



To gather your input!





























































































PARK EDGE TREATMENT

Instructions



IMAGE BOARD ACTIVITY

- Review the virtual imageboard and select your top 12 ideas!
- Don't see your idea on the imageboard? Let us know what ideas you have that you didn't see pictured.

BREAKOUT ROOMS

- Engage with your group and discuss these questions:
 - O How do you see yourself using this space?
 - What kinds of spaces are missing in Dedham's current parks?
 - What ideas do you have that you didn't see pictured?

COMMUNITY DISCUSSION

• Learn what your neighbors are saying!

POLLEV QUESTIONS

How can you support this project?

- SHARE YOUR ENTHUSIASM WITH TOWN MEETING REPRESENTATIVES & THE SELECT BOARD (FRESHIDEAS@DEDHAM-MA.GOV)
- ENCOURAGE YOUR NEIGHBORS TO ATTEND FUTURE EVENTS!
- TO LEARN MORE ABOUT FUNDRAISING INFORMATION AND EFFORTS, CONTACT PETER SMITH (PSMITH@OXBOWPARTNERS.NET)

Keep the ideas coming and stay involved!

CONTACT

JOHN SISSON,
COMMUNITY DEVELOPMENT DIRECTOR

JSISSON@DEDHAM-MA.GOV (781)- 751-9175









@DedhamPlanning